

BUTKO SHORT PLAT NO.20-100499-000-00-SU CITY OF FEDERAL WAY KING COUNTY, WASHINGTON

DEDICATION

KNOW ALL PEOPLE BY THESE PRESENTS THAT WE, THE UNDERSIGNED OWNERS OF INTEREST IN THE LAND HEREBY SHORT SUBDIVIDED, HEREBY DECLARE THIS SHORT PLAT TO BE THE GRAPHIC REPRESENTATION OF THE SHORT SUBDIVISION MADE HEREBY, AND DO HEREBY DEDICATE TO THE PUBLIC FOREVER ALL THE EASEMENTS AND TRACTS SHOWN ON THIS SHORT PLAT FOR ALL PUBLIC PURPOSES AS INDICATED THEREON. INCLUDING BUT NOT LIMITED TO PARKS. OPEN SPACE. UTILITIES AND DRAINAGE UNLESS SUCH EASEMENTS OR TRACTS ARE SPECIFICALLY IDENTIFIED ON THIS SHORT PLAT AS BEING DEDICATED OR CONVEYED TO A PERSON OR ENTITY OTHER THAN THE PUBLIC, IN WHICH CASE WE DO HEREBY DEDICATE SUCH EASEMENTS, OR TRACTS TO THE PERSON OR ENTITY IDENTIFIED AND FOR THE PURPOSE STATED.

FURTHER, THE UNDERSIGNED OWNERS OF THE LAND HEREBY SHORT SUBDIVIDED WAIVE FOR THEMSELVES, THEIR HEIRS AND ASSIGNS AND ANY PERSON OR ENTITY DERIVING TITLE FROM THE UNDERSIGNED, ANY AND ALL CLAIMS FOR DAMAGES AGAINST THE CITY OF FEDERAL WAY, ITS SUCCESSORS AND ASSIGNS WHICH MAY BE OCCASIONED BY THE ESTABLISHMENT, CONSTRUCTION, OR MAIN-TENANCE OF ROADS AND/OR DRAINAGE SYSTEMS WITHIN THIS SHORT SUBDIVISION OTHER THAN CLAIMS RESULTING FROM INADEQUATE MAINTENANCE BY THE CITY OF FEDERAL WAY.

FURTHER, THE UNDERSIGNED OWNERS OF THE LAND HEREBY SHORT SUBDIVIDED AGREE FOR THEMSELVES, THEIR HEIRS AND ASSIGNS TO INDEMNIFY AND HOLD THE CITY OF FEDERAL WAY, ITS SUCCESSORS AND ASSIGNS, HARMLESS FROM ANY DAMAGE, INCLUDING ANY COSTS OF DEFENSE, CLAIMED BY PERSONS WITHIN OR WITHOUT THIS SHORT SUBDIVISION TO HAVE BEEN CAUSED BY ALTERATIONS OF THE GROUND SURFACE, VEGETATION, DRAINAGE, OR SURFACE OR SUB-SURFACE WATER FLOWS WITHIN THIS SHORT SUBDIVISION OR BY ESTABLISHMENT, CON-STRUCTION OR MAINTENANCE OF THE ROADS WITHIN THIS SHORT SUBDIVISION. PROVIDED, THIS WAIVER AND INDEMNIFICATION SHALL NOT BE CONSTRUED AS RELEASING THE CITY OF FEDERAL WAY, ITS SUCCESSORS OR ASSIGNS, FROM LIABILITY FOR DAMAGES, INCLUDING THE COST OF DEFENSE, RESULTING IN WHOLE OR IN PART FROM THE NEGLIGENCE OF THE CITY OF FEDERAL WAY, ITS SUCCESSORS, OR ASSIGNS

THIS SUBDIVISION, DEDICATION WAIVER OF CLAIMS AND AGREEMENT TO HOLD HARMLESS IS MADE WITH THE FREE CONSENT AND IN ACCORDANCE WITH THE DESIRES OF SAID OWNERS.

RECORDING NO.

NORMAN E. LARSON.

FILED FOR RECORD THIS _____ DAY OF ___

___.M. IN BOOK _____ OF SURVEYS AT PAGE _____ AT THE REQUEST OF

NAME	NAME
I CERTIFY THAT I K	STATE OF) COUNTY OF) NOW OR HAVE SATISFACTORY EVIDENCE THAT
	AND ACKNOWLEDGED IT TO BE (HIS/HER) FREE AND SES AND PURPOSES MENTIONED IN THE INSTRUMENT. SIGNATURE OF NOTARY PUBLIC PRINTED NAME DATED MY APPOINTMENT EXPIRES
I CERTIFY THAT I K	STATE OF) COUNTY OF) SNOW OR HAVE SATISFACTORY EVIDENCE THAT
	AND ACKNOWLEDGED IT TO BE (HIS/HER) FREE AND ISES AND PURPOSES MENTIONED IN THE INSTRUMENT. SIGNATURE OF NOTARY PUBLIC PRINTED NAME DATED MY APPOINTMENT EXPIRES

APPROVALS:

CITY OF FEDERAL WAY

EXAMINED AND APPROVED THIS ____ DAY OF _____, 20___.

DEPUTY PUBLIC WORKS DIRECTOR EXAMINED AND APPROVED THIS ____ DAY OF _____, 20___.

COMMUNITY DEVELOPMENT DIRECTOR

EXAMINED AND APPROVED THIS ____ DAY OF _____, 20___. ASSESSOR DEPUTY ASSESSOR

DEPARTMENT OF ASSESSMENTS

KING COUNTY

ACCOUNT NUMBER: 0114700140

RECORDING NO. VOL. /PAGE 100 200 NASCALE:

A PORTION OF THE NW 1/4 OF THE SE 1/4 OF SECTION 24, TOWNSHIP 21 N., RANGE 3 E., W.M.

KING COUNTY HEALTH DEPARTMENT

EXAMINED AND APPROVED THIS ____ DAY OF _____, 20___.

DESCRIPTION:

(TAX PARCEL 0114700140):

LOT B OF CITY OF FEDERAL WAY BOUNDARY LINE ADJUSTMENT NO. 19-103970-00-SU, RECORDED UNDER RECORDING NO.20191209900007, RECORDS OF KING COUNTY, WASHINGTON.

SITUATE IN THE CITY OF FEDERAL WAY, COUNTY OF KING, STATE OF WASHINGTON.

MORE PARTICULARLY DESCRIBED AS FOLLOWS:

LOT 14, AND THE WEST 30.20 FEET OF LOT 15, ALDERWOOD SOUTH, DIVISION #2, ACCORDING TO THE PLAT THEREOF, RECORDED IN VOLUME 89 OF PLATS, PAGE 5, RECORDS OF KING COUNTY, WASHINGTON.

SITUATE IN THE COUNTY OF KING, STATE OF WASHINGTON.

TOGETHER WITH A PORTION OF THE FOLLOWING DESRCIDED PROPERTY:

LOT C OF CITY OF FEDERAL WAY BOUNDARY LINE ADJUSTMENT NO. 15-103833-00-SU, RECORDED UNDER RECORDING NO.20160426900002, RECORDS OF KING COUNTY, WASHINGTON.

SITUATE IN THE COUNTY OF KING, STATE OF WASHINGTON.

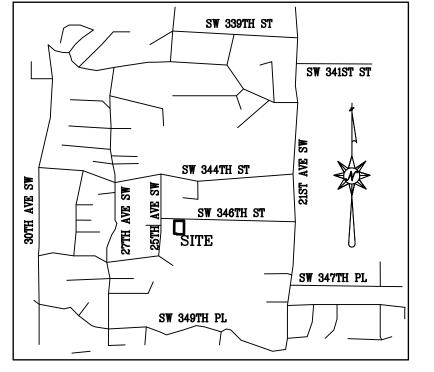
MORE PARTICULARLY DESCRIBED AS FOLLOWS:

BEGINNING AT THE NORTHWEST CORNER OF THE ABOVE DESCRIBED LOT C; THENCE SOUTH 89°29'34" EAST, ALONG THE NORTH LINE THEREOF, A DISTANCE OF 76.83 FEET; THENCE SOUTH 00 °30 '37" WEST, A DISTANCE OF 12.00 FEET; THENCE NORTH 89 29 34" WEST, A DISTANCE OF 76.86 FEET TO THE WEST LINE OF SAID LOT C; THENCE NORTH 00°41'07" EAST, ALONG SAID WEST LINE, A DISTANCE OF 12.00 FEET TO THE POINT OF BEGINNING.

NOTES AND RESTRICTIONS:

- 1) THE MONUMENT CONTROL SHOWN FOR THIS SITE WAS ACCOMPLISHED BY FIELD TRAVERSE UTILIZING A ONE (1) SECOND THEODOLITE WITH INTEGRAL ELECTRONIC DISTANCE MEASURING METER (GEODIMETER 600) AND REAL TIME KINEMATIC (RTK) / STATIC GLOBAL POSITIONING SYSTEM (GPS). LINEAR AND ANGULAR CLOSURE OF THE TRAVERSES MEET THE STANDARDS OF WAC 332-130-090.
- UTILITIES OTHER THAN THOSE SHOWN MAY EXIST ON THIS SITE. ONLY THOSE WHICH ARE VISIBLE OR HAVING VISIBLE EVIDENCE OF THEIR INSTALLATION ARE SHOWN HEREON
- THIS SURVEY REPRESENTS PHYSICAL IMPROVEMENT CONDITIONS AS THEY EXISTED DECEMBER 5, 2019, THE DATE OF THIS FIELD SURVEY.
- FULL RELIANCE FOR LEGAL DESCRIPTIONS AND RECORDED EASEMENTS HAVE BEEN PLACED ON THE TITLE REPORT FROM CHICAGO TITLE INSURANCE COMPANY COMMITMENT ORDER NO. 0161739-TR, DATED SEPTEMBER 27, 2019. NO ADDITIONAL RESEARCH HAS BEEN ATTEMPTED.
- OFFSET DIMENSIONS SHOWN HEREON ARE MEASURED PERPENDICULAR TO PROPERTY LINES.

VICINITY MAP:



SCALE: 1" = 1000


CORDING CERTIFICATE: LA	AND S	SURVEYOR'S	CERTIFICA
----------------------------	-------	------------	-----------

_, 20__ AT __ : ₋

SUPERINTENDENT OF RECORDS

THIS SHORT PLAT CORRECTLY REPRESENTS A SURVEY MADE BY ME OR UNDER MY DIRECTION IN CONFORMANCE WITH THE REQUIREMENTS OF APPROPRIATE STATE AND CITY STATUTE AND ORDINANCE IN APRIL, 2020.

> NORMAN E. LARSON CERTIFICATE NO.22338



	POINTE Consultants, Inc., P.S. 14209 29th Street East, #105 - Sumner, WA 98390 253-987-5924 main 253-987-7859 fax
	DRAWN BY: CHECKED BY: N. LADCON

CENTTDE

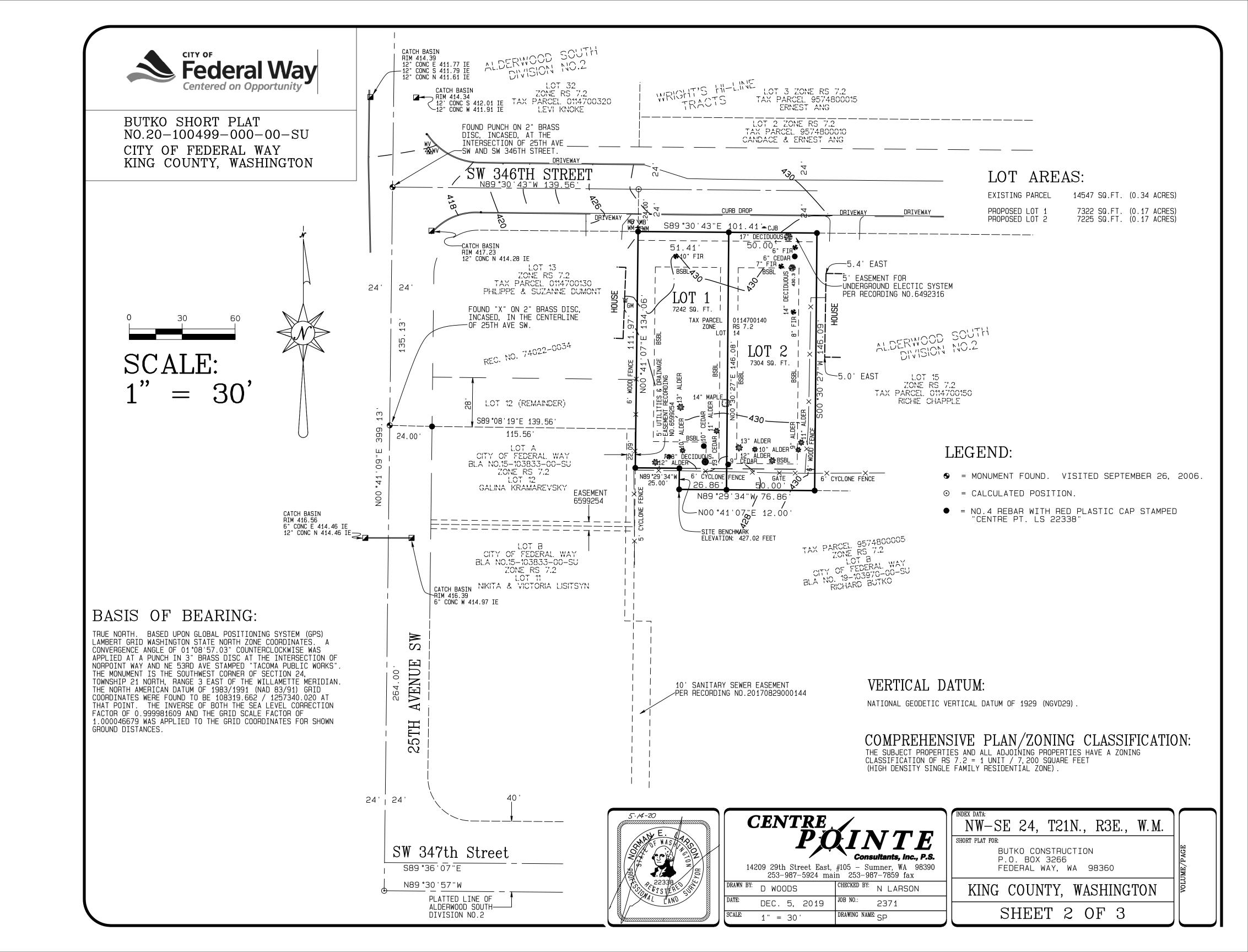
DEC. 5, 2019 2371 LAYER LIST: 1" = 1000 SP

NW-SE 24, T21N., R3E.	, W.M.
SHORT PLAT FOR:	
BUTKO CONSTRUCTION P.O. BOX 3266	lun 09 2 020

KING COUNTY, WASHING DEVELOPMENT

SHEET 1 OF 3

FEDERAL WAY, WA 98360

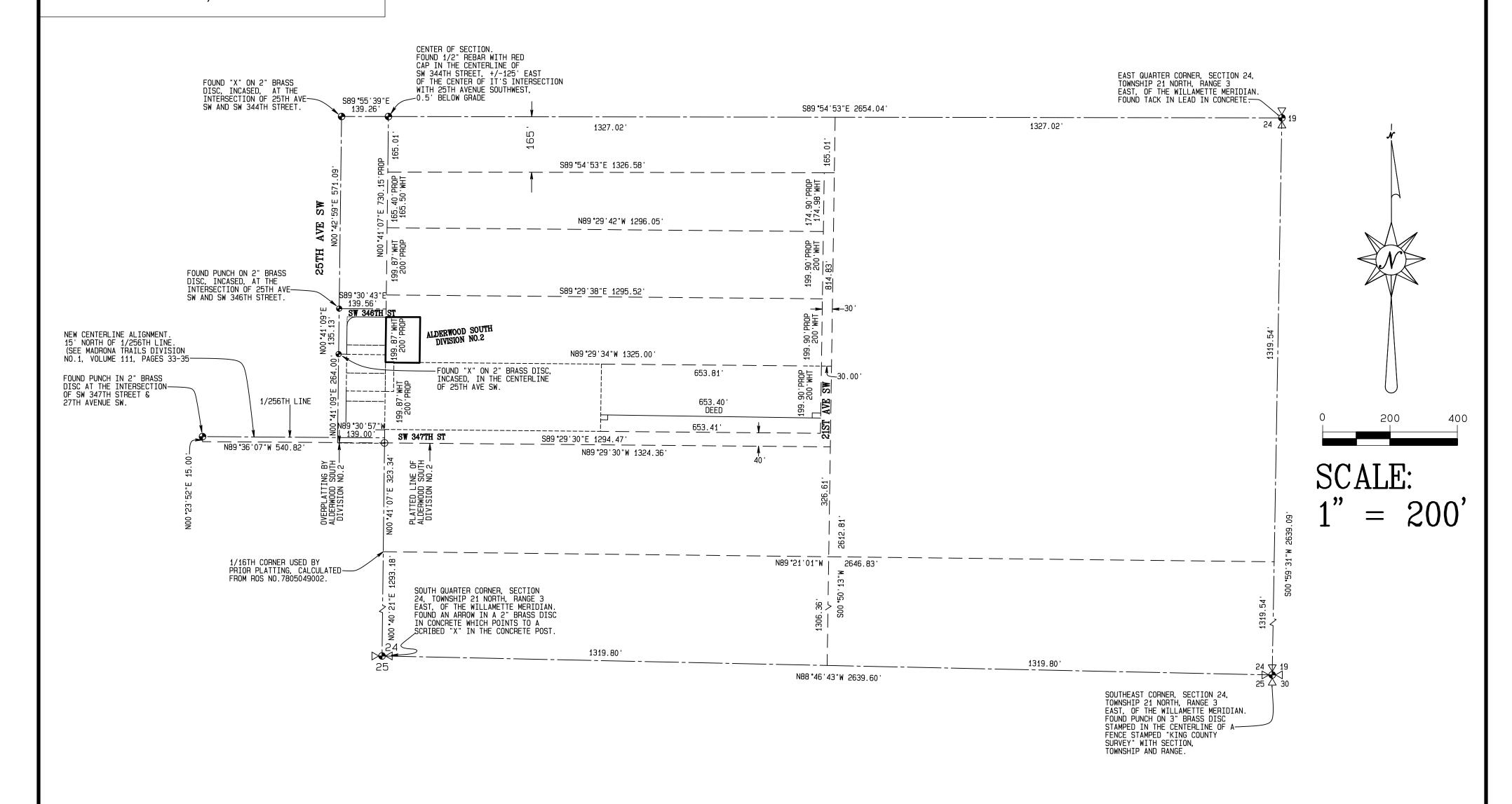





BUTKO SHORT PLAT NO.20-100499-000-00-SU CITY OF FEDERAL WAY KING COUNTY, WASHINGTON

LEGEND:

- = MONUMENT FOUND. VISITED SEPTEMBER 26, 2006.







14209 29th Street East, #105 - Sumner, WA 98390 253-987-5924 main 253-987-7859 fax

DRAWN BY:	D WOODS	CHECKED BY: N LARSON
DATE:	DEC. 4, 2019	JOB NO.: 2371
SCALE: 1" = 200'		DRAWING NAME: SP

NW-SE 24, T21N., R3E., W.M.

SHORT PLAT FOR:

BUTKO CONSTRUCTION
P.O. BOX 3266
FEDERAL WAY, WA 98360

KING COUNTY, WASHINGTON

SHEET 3 OF 3